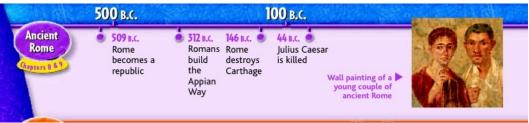
QUEST FOR KNOWLEDGE



Use the timelines to the to answer the following:

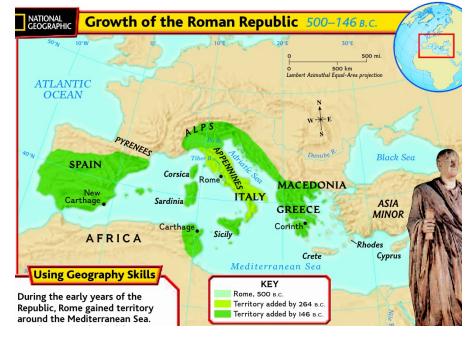
- 1.When did Rome become a republic?
- 2.How many years will pass between Rome becoming a republic and the first emperor of Rome?
- 3. What can we conclude from the fact that 96 A.D. begins the rule of the 'Good Emperors'?





Study the map to the left and answer the following:

- 4. What time period does the map represent (what year)?
- 5. Based upon the location of Rome, what is the original name for the people that lived there?
- 6. What other culture would have been most likely to have influenced Rome?
- 7. What mountain range divides Italy from the rest of Europe?
- 8. What people from North Africa were also interested in controlling the area around Italy?



Study the map to the left and answer the following:
9. What time period is represented by the map?

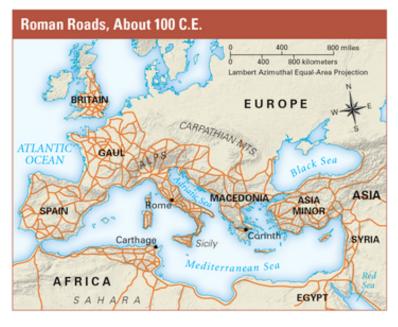
- 10.By 146 B.C., list two cultures that had been taken over by the Romans (compare to map above).
- 11. By what year had Rome taken control of Italy?

state of Carthage (KAHR • thihj) on the coast of North Africa. It had been founded around

The war started when the Romans sent an army to Sicily to prevent a Carthaginian



- 12. What wars are shown on this map?
- 13. How many years did they last?
- 14. What two groups fought this war?
- 15. What is the name of the general that invaded Rome?
- 16. What two geographic barriers did the general named is question 3 have to cross to reach Italy?
- 17. What is the name of the Roman General that invaded North Africa?
- 18. Compare to the map above. Who won this war?



- 19. What does this map show?
- 20. 100 C.E. is the same as 100 A.D.

Taking that into account, how many years have passed since rome began around 500 B.C?

- 21. What three continents does the Roman Empire touch?
- 22. What can we determine about the Roman Empire from the fact the roads stop around the Carpathian Mountains?

23. Romans called the Mediterranean Sea the

'Mare Nostrum' which is Latin for 'Our Sea'. From the map, why do you think they called it this?